#### **Darlene Christensen**

From: Reddick, Ernest L. < Ernest.Reddick@DOS.MyFlorida.com>

**Sent:** Thursday, April 13, 2017 1:16 PM

To: Darlene Christensen
Cc: County Ordinances

**Subject:** Emailing - Hernando20170413\_Ordinance2017\_13\_Ack.pdf

**Attachments:** Hernando20170413\_Ordinance2017\_13\_Ack.pdf

The Department of State is committed to excellence. Please take our <u>Customer Satisfaction Survey</u>.



RICK SCOTT
Governor

**KEN DETZNER**Secretary of State

April 13, 2017

Honorable Don Barbee Jr. Hernando County Clerk's Office 20 North Main Street, Rm. 3621 Brooksville, Florida 34601

Attention: Darlene Christensen, Administrative Services

Dear Mr. Barbee:

Pursuant to the provisions of Section 125.66, Florida Statutes, this will acknowledge receipt of your electronic copy of Hernando County Ordinance No. 2017-13, which was filed in this office on April 13, 2017.

Sincerely,

Ernest L. Reddick Program Administrator

ELR/lb

7 8 9

 AN ORDINANCE AMENDING THE HERNANDO COUNTY COMPREHENSIVE PLAN BY AMENDING SECTION E RELATING TO THE FUTURE LAND USE MAP; APPROVING AND ADOPTING CPAM1605; PROVIDING FOR TRANSMITTAL TO THE STATE REVIEW AGENCIES; PROVIDING FOR APPLICABILITY; PROVIDING FOR SEVERABILITY; PROVIDING FOR CONFLICTING PROVISIONS; PROVIDING FOR FILING WITH THE DEPARTMENT OF STATE AND PROVIDING FOR AN EFFECTIVE DATE.

WHEREAS, in 1985, the Florida Legislature adopted the Local Government Comprehensive Planning and Land Development Regulation Act as set forth in §§ 163.3161 through 163.3215 Florida Statutes (the "Act"); and,

WHEREAS, on June 7, 1989, the Board of County Commissioners adopted Ordinance 89-9 which adopted the Hernando County Comprehensive Plan, as such Plan or portions thereof have been subsequently amended ("Comprehensive Plan"); and,

WHEREAS, the Hernando County Board of County Commissioners ("BOCC"), following a public hearing on January 24, 2017, approved amending Section E of the County's adopted Comprehensive Plan relating to the Future Land Use Map (a complete copy of the amendment is attached as Exhibit "A" hereto and made a part hereof) and referred to as CPAM1605; and,

WHEREAS, the County subsequently transmitted CPAM1605 to the State Land Planning Agency for review pursuant to the Act, and was assigned Hernando County 17-1ESR; and,

WHEREAS, the State Land Planning Agency and the Review Agencies reviewed CPAM1605 and, thereafter, comments concerning same were submitted to the County; and,

WHEREAS, the BOCC finds and determines that CPAM1605 is internally consistent with other Elements and Policies of the Hernando County Comprehensive Plan, and is now ready for final adoption by the BOCC; and,

WHEREAS, the BOCC conducted a second public hearing on April 11, 2017, in connection with final adoption of the CPAM1605, as an amendment to the County's adopted Comprehensive Plan.

**WHEREAS**, CPAM1605 will be transmitted to State Land Planning Agency and Review Agencies.

### NOW THEREFORE BE IT ORDAINED BY THE BOARD OF COUNTY COMMISSIONERS OF HERNANDO COUNTY, FLORIDA:

**SECTION I.** Recitals. The recitals set forth above are true and correct and incorporated herein by this reference; and

SECTION II. Adopting CPAM1605 (Hernando County 17-1ESR). CPAM1605 (Hernando County 17-1ESR), attached as Exhibit "A" hereto and incorporated herein by this reference, is hereby approved and adopted and the Hernando County Comprehensive Plan is amended accordingly, subject to the Effective Date provision (Section X) below.

**SECTION III.** Execution. The Chairman of the Hernando County Board of County Commissioners is hereby authorized to execute this ordinance, and all related documents.

SECTION IV. Transmittal to State Land Planning Agency and Review Agencies. County staff shall transmit an executed copy of this ordinance to the State Land Planning Agency and Review Agencies within ten (10) days of adoption hereof pursuant to § 163.3184, Florida Statutes.

**SECTION V.** Publication. This ordinance shall be published as required by law.

**SECTION VI.** Applicability. This Ordinance shall be applicable throughout the unincorporated area of Hernando County.

**SECTION VII.** Severability. It is declared to be the intent of the Board of County Commissioners that if any section, subsection, clause, sentence, phrase, or provision of this ordinance is for any reason held unconstitutional or invalid, the invalidity thereof shall not affect the validity of the remaining portions of this ordinance.

**SECTION VIII.** Conflicting Provisions. Special acts of the Florida Legislature applicable only to unincorporated areas of Hernando County, Hernando County ordinances, County resolutions, or parts thereof, in conflict with this ordinance are hereby superseded by this ordinance to the extent of such conflict except for ordinances concerning either adoption or amendment of the Comprehensive Plan, pursuant to Chapter 163, part II, Florida Statutes.

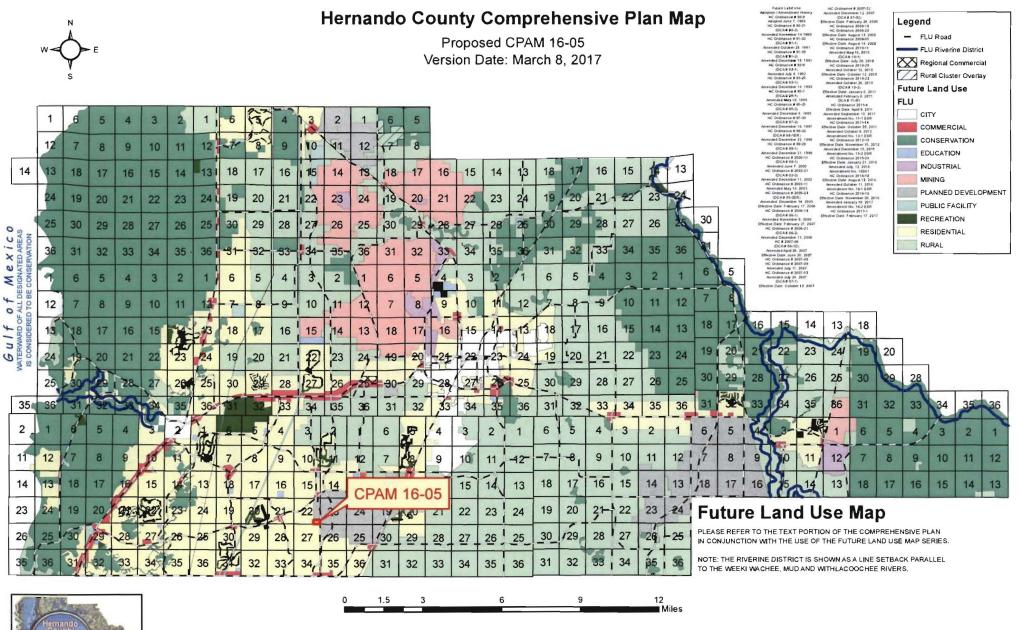
**SECTION IX.** Filing with the Department of State. The clerk shall be and is hereby directed forthwith to send a certified copy of this ordinance or electronically transmit the ordinance by email to the Bureau of Administrative Code, Department of State, R.A. Gray Bldg., Room 101, 500 S. Bronough Street, Tallahassee, FL 32399-0250.

SECTION X. Effective Date. This Ordinance shall take effect upon filing with the Florida Secretary of State; however, the adopted amendment (CPAM1605) shall take effect, and be considered an amendment to the Hernando County Comprehensive Plan, if the amendment is not timely challenged, 31 days after the State Land Planning Agency notifies the local government that the plan amendment package is complete or as otherwise provided in § 163.3184, Fla. Stat. If timely challenged, this amendment shall become effective on the date the State Land Planning Agency or the Administration Commission enters a final order determining this adopted amendment to be in compliance. No development orders, development permits, or land uses dependent on this Amendment may be issued or commence before it has become effective. If a final order of noncompliance is issued by the Administrative Commission, this amendment may nevertheless be made effective by adoption of a resolution affirming its effective status, a copy of which resolution shall be sent to the state land planning agency.

1	BE IT ORDAINED BY THE BOARD OF COUNTY COMMISSIONERS OF
2	<b>HERNANDO COUNTY</b> in Regular Session this 11th day of April, 2017.
3	
4	BOARD OF COUNTY COMMISSIONERS
5	HERNANDO COUNTY, FLORIDA
6	By Dailene M. Christenson
7	By Darlene M. Christensen
8	Attest: DEPUTY CLERK By: Wayne the
9	DONALD C. BARBEE, JR., CLERK WAYNE DUKES, CHAIRMAN
10	
11	WINTY COMMIN
12	
13	NA AAA
14	(SEAL)
15	
16	Approved as to Form and
17	Legal Sufficiency
18	
19	By: Lah () I Man
20	Assistant County Attorney

# **EXHIBIT** A

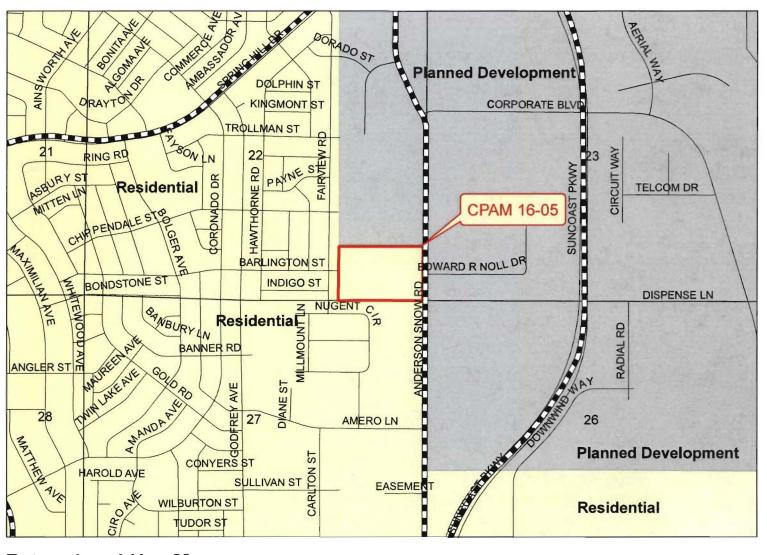
## **CPAM1605**

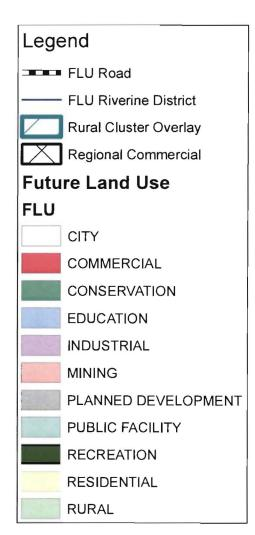


#### Hernando County Comprehensive Plan Map



Proposed CPAM 16-05 Version Date: March 8, 2017







PLEASE REFER TO THE TEXT PORTION OF THE COMPREHENSIVE PLAN IN CONJUNCTION WITH THE USE OF THE FUTURE LAND USE MAP SERIES. NOTE: THE RIVERINE DISTRICT IS SHOWN AS A LINE SETBACK PARALLEL TO THE WEEK! WACHEE, MUD AND WITHLACOOCHEE RIVERS.



